















Engaging with the **viscous porosity*** of Morecambe Bay

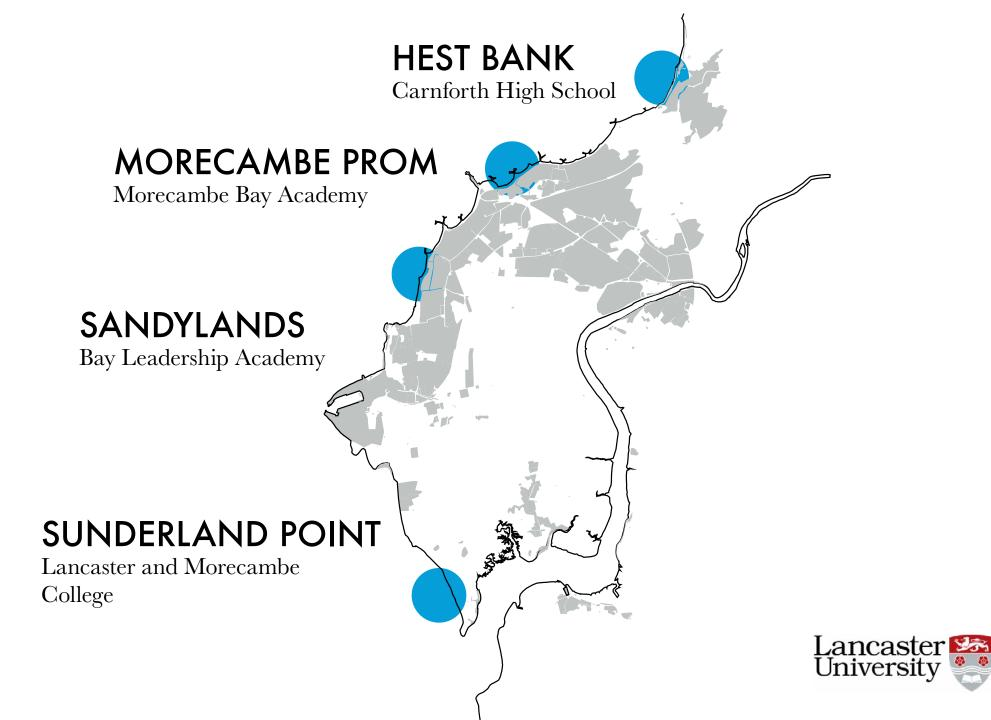
* after: Tuana, 2008





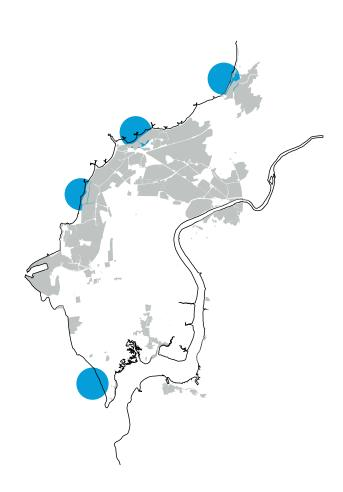






DATA

PARTNERS



Predictions and strategies: Shoreline Management Plan

- North West Regional Coastal Monitoring Programme

- Lancaster City Council (Coastal Risk Management Authority for the South Morecambe Bay coastline)

Historical data

Photographs, documents, personal histories

- Lancashire Archives
- Lancaster Maritime Museum
- Heysham Heritage Association

Monitoring

Understanding current patterns of change through data collection and observation

- Environment Agency



TEAM



Joseph Earl

Lancaster Environment Centre

Dr Liz Edwards

Future Places Centre (Lancaster University)

Dr Serena Pollastri

Imagination Lancaster

Dr Suzana Ilic

Lancaster Environment Centre




















PH. THE VISITOR, 1983

"After that the face of the resort was **changed for ever**," explains Chris.

"The council pressed ahead with a plan to improve the **sea defences** which has left us with the sea front we see today; less sand and beach, more groynes, those large boulders placed strategically to withstand the elements."







MAPPING HISTORICAL CHANGES








UNDERSTANDING MODELS AND PREDICTIONS
















Abby
(Bay Leadership
Academy)





Maya (Lancaster and Morecambe College)





Bowman and Amelia (Carnforth High School)





Adam
(Lancaster and
Morecambe College)






Toby, Jacob, Junior) (Morecambe Bay Axademy)


































































Lancaster Maritime Museum





Festival of Social Science - guided walk along the Lune

Sunderland Point



THANK YOU

Serena Pollastri

s.pollastri@lancaster.ac.uk

Suzana Ilic

s.ilic@lancaster.ac.uk

Liz Edwads

liz.edwards@lancaster.ac.uk







